Climate Services Division

ENSO Update

El Niño-Southern Oscillation continues in neutral condition

ISO 9001:2015 Certified Climate Services

Volume 17: Issue 04 Issued: July 25, 2024 Next: September 25, 2024

Fiji Meteorological Service

Content

In Brief

History and Current Situation

ENSO Outlook

Status of ENSO Indicators

Explanatory Note: El Niño and La Niña

In Brief

- ENSO neutral conditions continues to persist in the tropical Pacific Ocean.
- Sea surface temperatures in the central tropical Pacific is likely to continue to cool in the coming months.
- ENSO-neutral conditions are likely to persist until at least August to October 2024, with a transition to La Niña state likely during September to November 2024 period.
- During neutral ENSO conditions, Fiji generally experiences average rainfall. However, local weather systems and lingering effects of the recent El Niño event, can still cause variations, especially during the Dry Season.
- Fiji Met Service will continue to closely monitor ENSO conditions and provide updates accordingly.

History and Current Situation

History

The sea surface temperatures in the central and eastern equatorial Pacific Ocean warmed during July 2023, with most oceanic and atmospheric indicators implying an establishment of a weak El-Niño event. Since then the Pacific Ocean has been consistent with a weak El-Niño event. From October onwards, the event intensified into a moderate El Niño, peaked in December, slowly decayed during the first quarter and returned to neutral state during April 2024.

Current Situation

The El Niño-Southern Oscillation (ENSO) status is currently neutral. SSTs in the central Pacific Ocean are currently neutral, but have been cooling since December 2023. The surface cooling is sustained by deep waters surfacing in the central and eastern Pacific. Since June, the rate of cooling at both the surface and depth have slowed. Atmospheric patterns, including surface pressure, are currently ENSO-neutral.

The SOI for June 2024 was -3.1, with a 5-month running mean of -3.1. The latest 30-days average SOI until 21st July, 2024, was -2.9. Trade winds have been slightly stronger than average in the central and western equatorial Pacific, with near-average winds in the eastern Pacific. Cloudiness near the equatorial Date Line is currently above average, although it has been close to average during most of July. Overall, the oceanic and atmospheric indicators are indicative of neutral ENSO conditions.

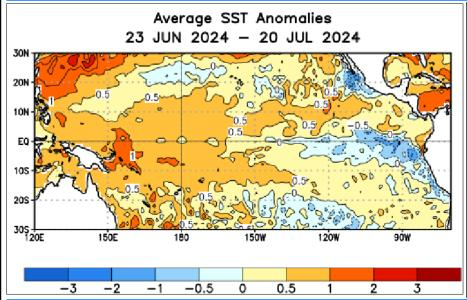
ENSO Outlook

Sea surface temperatures in the central Pacific are likely to cool in the coming months, with reaching to La Niña levels expected around the September to November 2024 period.

The current ENSO-neutral status continues, with a transition to La Niña state is likely during August to October 2024. FMS will continue to monitor the ENSO conditions closely and provide updates accordingly.

During ENSO-neutral conditions, Fiji is likely to experience average rainfall. However, local weather systems and other climate influences can still cause variations in rainfall during ENSO-neutral periods. Additionally, the lag effect of the past El Niño may continue to impact rainfall during the dry season.

Figure 1: Sea Surface Temperatures (SSTs) in the Pacific Ocean

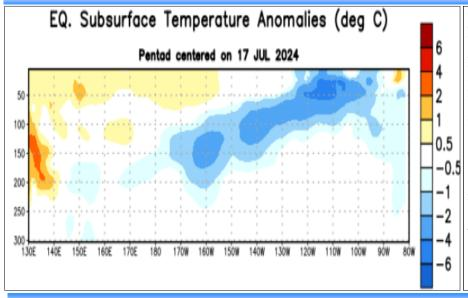


Sea surface temperatures (SSTs) were above average in the western and west-central Pacific Ocean. In contrast, SSTs ranged from near to below average in the east-central and eastern Pacific Ocean.

[Sustained warm SSTs in the equatorial Pacific Ocean are associated with El Niño events and cool anomalies with La Niña events].

Image source: USA's National Oceanic and Atmospheric Administration (NOAA).

Figure 2: Sub-surface Waters in the Equatorial Pacific Ocean

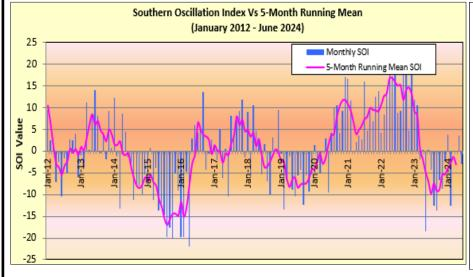


The eastern equatorial Pacific Ocean has experienced persistent negative subsurface temperature anomalies that have extended to the surface. These below average temperatures have remained at depth in the central Pacific Ocean, with slightly above average temperatures near the surface.

[Waters below the surface of the ocean are good indicator of what may eventually happen at the surface in the coming months].

Image source: NOAA.

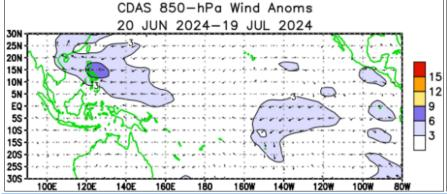
Figure 3: Southern Oscillation Index (SOI)



The SOI for June 2024 was -3.1, with the 5-month running mean of -3.1. The latest 30-days average SOI to 21st July 2024 was -2.9.

[Sustained values of SOI above +7 indicate presence of La Niña event and sustained values below -7 signify El Niño event].

Figure 4: Near surface winds in the Pacific Ocean

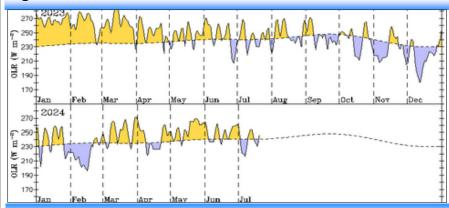


Trade winds have been slightly stronger than average in the central and western equatorial Pacific, with close to average winds observed over the eastern Pacific.

[During El Niño there is a sustained weakening, or reversal, of the trade winds across much of the tropical Pacific. Conversely, during La Niña, there is a sustained strengthening of the trade winds].

Image source: NOAA.

Figure 5 : Cloudiness near the Dateline

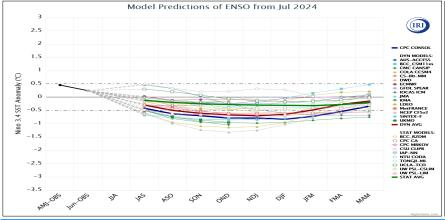


Cloudiness near the equatorial Date Line is currently *above average*. For most of July, cloudiness has been close to average.

[Equatorial cloudiness near the Date Line typically increases during El Niño (negative OLR anomalies) and decreases during La Niña (positive OLR anomalies)].

Image source: Australian Bureau of Meteorology.

Figure 6: Climate Model Predictions of ENSO



Climate models on average show that the current ENSO-neutral state will persist until at least August to October 2024, with a transition to La Niña state likely during September to November 2024 period.

Image source: International Research Institute for Climate and Society.

Explanatory Note - El Niño and La Niña

ENSO is an irregular cycle of persistent warming and cooling of SSTs in the tropical Pacific Ocean. The warm extreme is known as El Niño and cold extreme, La Niña.

The term El Niño was given to a warming of the ocean near the Peruvian coast in South America that appears around Christmas. Scientists now refer to an El Niño event as sustained warming over a large part of central and eastern equatorial Pacific Ocean. This warming is usually accompanied by persistent negative values of Southern Oscillation Index (SOI), a decrease in the strength or reversal of the Trade winds, increase in cloudiness near Dateline in the equatorial Pacific and a reduction in rainfall over most of Fiji (not immediate effect as there is a lag period) which can, especially during moderate to strong events, lead to drought.

La Niña is a sustained cooling of the central and eastern equatorial Pacific Ocean. The cooling is usually accompanied by persistent positive values of SOI, an increase in strength of the equatorial Trade winds, decrease in cloudiness near the Dateline in the equatorial Pacific and higher than average rainfall for most of Fiji (not immediate effects as there is a lag period), with frequent and sometimes severe flooding, especially during the wet season (November to April).